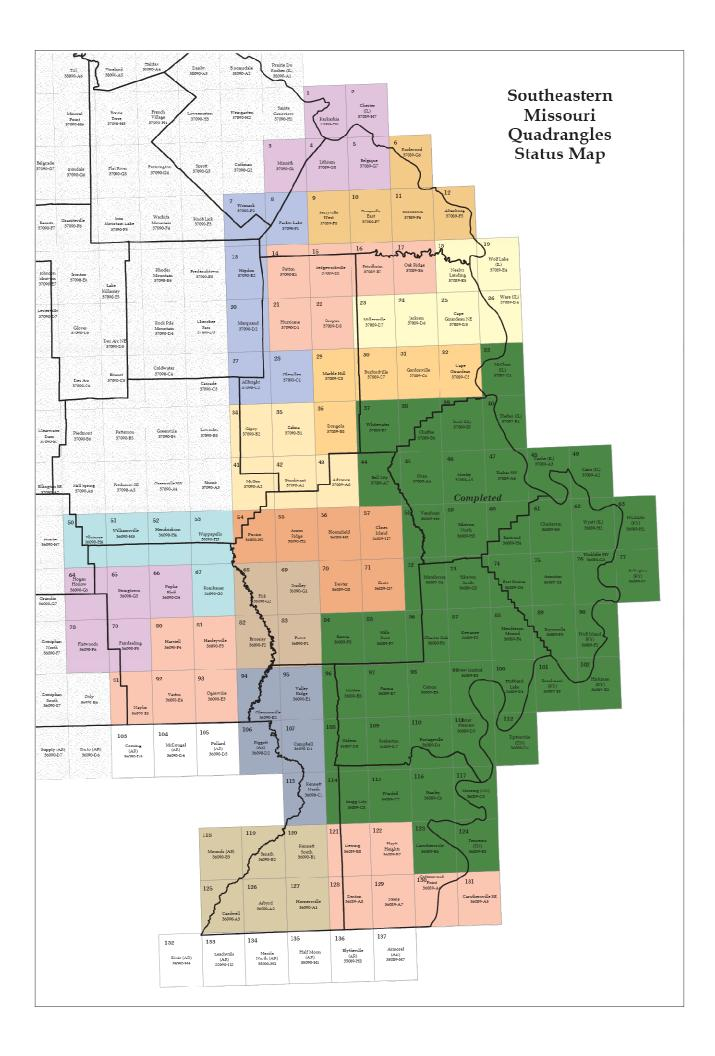
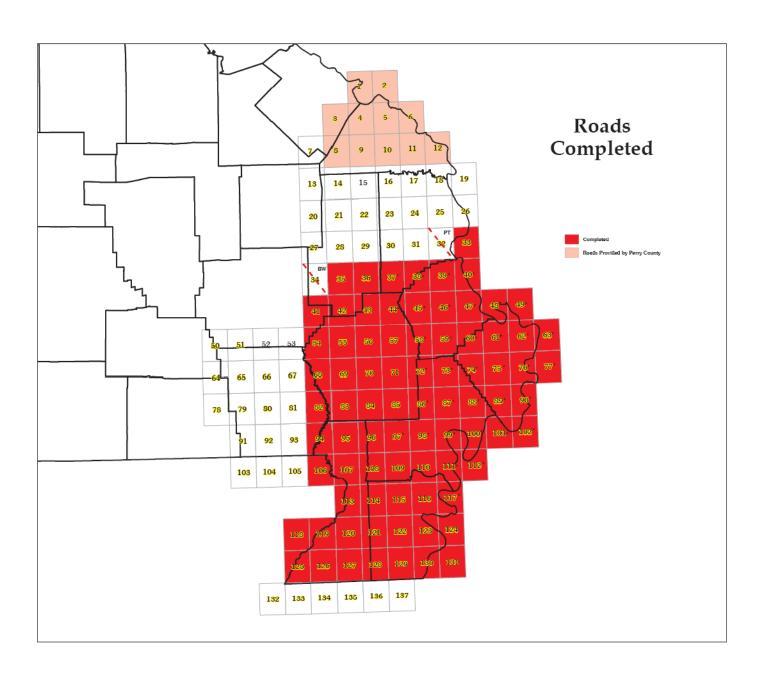
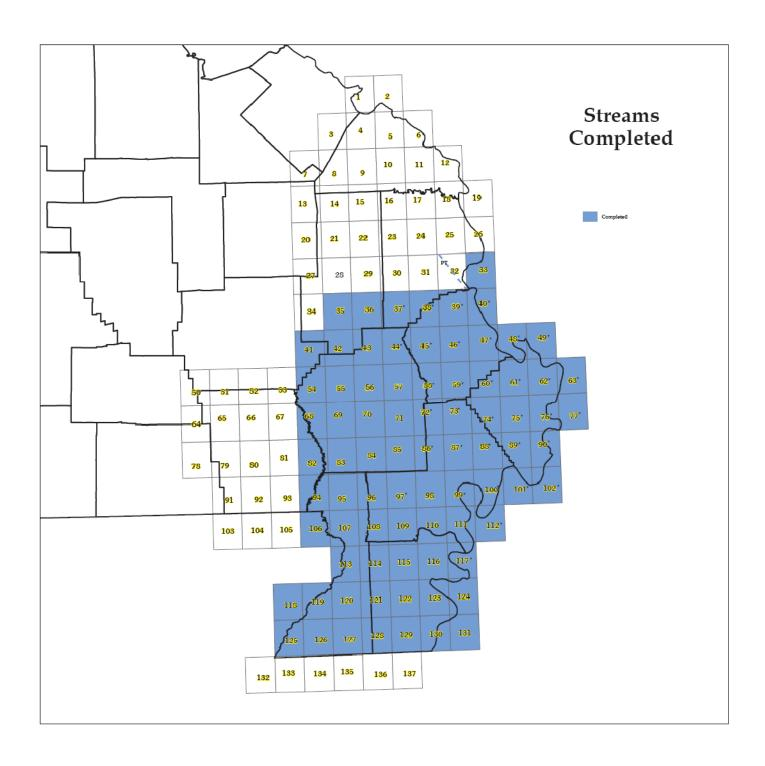
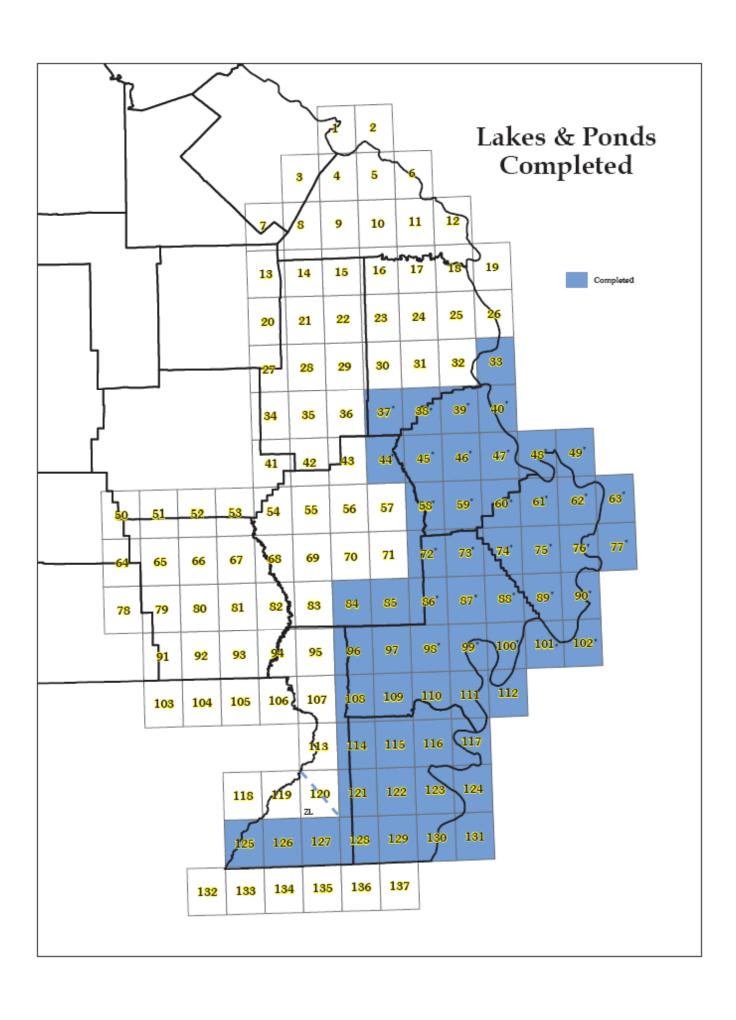


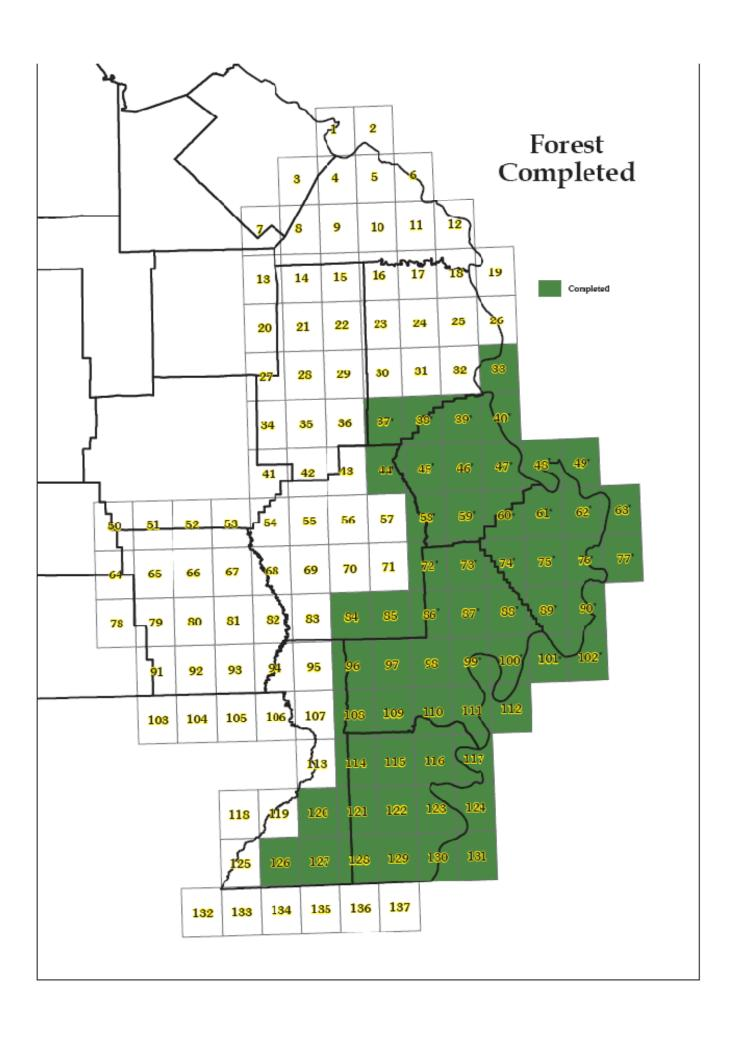
* Completed in 2008











Homeland Security Project Structures Status Sheet

County name	First Pass		Second Pass		Running Total		Status		
	# polygons	# points	# polygons	# points	# polygons	# points	First Pass	Second Pass	
Bollinger	431	10,301	423	11,402	423	11,402	1st pass finished (KS)	2nd pass finished (JF/BW)	
Butler	1,237	17,561	1,248	21,253	1,248	21,253	1st pass finished	2nd pass finished (JH/NH)	
Cape Girardeau	2,112	30,568	2,114	35,383	2,114	35,383	1st pass finished	2nd pass finished (NH)	
Dunklin	1,009	13,650	1,032	15,278	1,032	15,278	1st pass finished	2nd pass finished (KS)	
Mississippi	-	-	576	6,530	576	6,530	1st pass finished	2nd pass finished	
New Madrid	724	8,316	820	10,424	820	10,424	1st pass finished	2nd pass finished (JF)	
Pemiscot	521	8,561	533	9,447	533	9,447	1st pass finished (JF)	2nd pass finished (JF)	
Perry	-	-	1,220	13,979	1,220	13,979	1st pass finished	2nd pass finished (BR)	
Scott	-	-	2,138	17,121	2,138	17,121	1st pass finished	2nd pass finished	
* Ste. Genevieve	1,207	8,294			1,207	8,294	1st pass finished		
Stoddard	1,763	15,952	1,704	17,843	1,704	17,843	1st pass finished	2nd pass finished (KS)	
* Wayne	379	7,559			379	7,559	1st pass finished		
		Totals:			13,394	174,513			

Total number of features: 187,907

Updated: 5-Jun-09

Homeland Security Project Quadrangle Mapping and Data Development Status Sheet

Number of Completed	Map &	Layers					
Quads on:	Geopdf	Streams	Roads	Waterbodies	Forest		
1/8/2009	28	38	38	34	35		
5/11/2009	46	74	65	57	57		
6/5/2009	48	81	80	57	57		

^{* =} not in current quadrangle development area