Regional and Other Geospatial Education Opportunities

Patricia L. Drews, Ph.D.
GIScience Graduate Program Director
Northwest Missouri State University

North Central Regional Geospatial Symposium
Trenton, Missouri
October 24, 2012

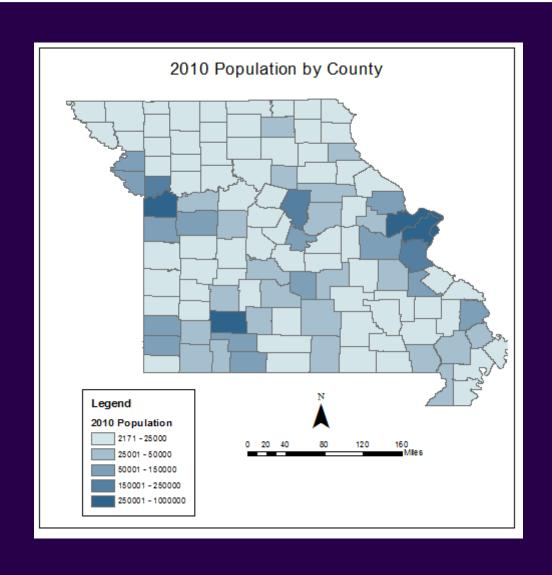


Geospatial Education or Software Training?

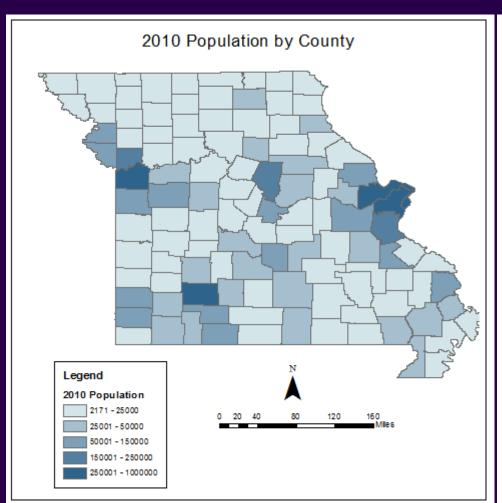
- Geospatial education
 - Learn and understand concepts and principles of geospatial technology so that the technology is used correctly
 - Avoid bad maps, inaccurate data, illogical analyses
- Geospatial software training
 - Learn and understand how to use software and its many capabilities
- Both are important, both overlap

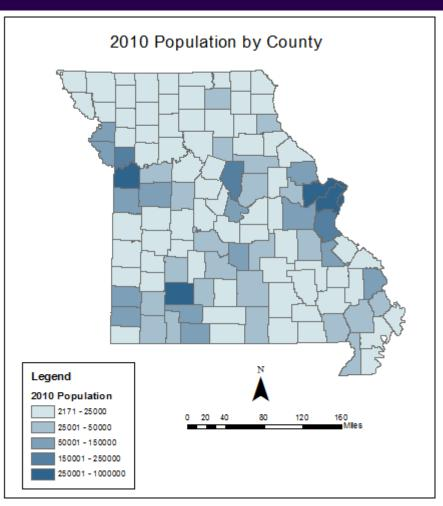


What is wrong with this map?



Use a Planar Coordinate System, not Latitude/Longitude





True or False?

Question: I want to use an overlay operation to find what soil types coincide geographically with parcels proposed for a new land fill. Soil data are at a scale of 1:24,000. Parcel data are at a scale of 1:1,200. My analysis results will be accurate at the scale of 1:1,200.

True or false?

Answer: False. Larger scale data do not improve the scale and resolution of smaller scale data.



Geospatial Education and Training Opportunities

- University and college courses and degree/certificate programs
- Software training courses by software vendors and others
- Tutorial books
- GIS conferences and workshops
- User groups



Northwest Missouri State University Online GIScience Programs

- Completely online M.S. and graduate certificate programs in Geographic Information Science (GIScience)
- M.S. degree: 32-35 credit hours, including a thesis
- Graduate certificate: 12-15 credit hours (4 or 5 courses)
- Courses taken for the certificate count towards the M.S. degree
- Courses run on the same academic calendar as oncampus courses
- For details, see www.nwmissouri.edu/dept/gis



Our Students

- Most are working full-time
- Previous courses or use of GIS is beneficial, but not required
- Average student takes 1-2 courses per term
- Time to complete:
 - M.S. degree: 3-4 years
 - Certificate: 1-2 years



"Non-degree Seeking" Option to Take a Course

- Students take a course or two without earning a degree or certificate
- Available when we have unused seats in our courses
- Non-degree seeking admission requirements: Online application (plus Bachelor's degree if enrolling as a graduate student)
- Option for those who want to take 1 or 2 courses
- Principles of GIS (32-545)
 - Foundation course in GIS
 - Can be taken for either undergraduate or graduate credit



Cost of Northwest's GIScience program

- \$359.72 per credit hour for graduate web course for Missouri resident, \$596.94 for non-Missouri resident
- Cost for Missouri residents:
 - M.S. degree about \$14,000
 - Certificate about \$6,000



Other University and College Programs

- University of Missouri Columbia, undergraduate and graduate certificate programs: http://geography.missouri.edu/giscert/
- University of Missouri Kansas City, Advanced Certificate in GIS
- Esri's online database of academic GIS programs: http://edcommunity.esri.com/universityprograms/onlinedb. cfm



Software Training Courses

- Esri software training courses
 - Instructor-led courses, both in classroom and online (\$515 per day)
 - Web-based courses
 - Generally, \$32 per 3-hour module
 - Some modules are free
 - Technical seminars
 - Free recorded technical presentations
 - Targeted topics
- Other software vendor training courses
- Independent software training

Tutorial Books and GIS Textbooks

- Esri Press tutorial books: www.esripress.esri.com
 - GIS Tutorial series
 - Getting to Know ArcGIS Desktop
- GIS textbooks
 - Mastering ArcGIS, by Maribeth Price, 5th edition, McGraw-Hill, 2012
 - An Introduction to Geographical Information Systems,
 by Ian Heywood, Sarah Cornelius, and Steve Carver,
 4th edition, Prentice Hall, 2011
 - GIS Fundamentals: A First Text on Geographic Information Systems, by Paul Bolstad, 4th edition, Eider Press, 2012

GIS Conferences and Workshops

- Paper sessions, short courses, vendor exhibits, networking
- Missouri Mappers Association, annual meeting July 23-26, 2013, www.missourimappers.org
- Two Missouri conferences held alternate years
 - Missouri GIS Conference, Feb. 19-21, 2013,
 Chesterfield, www.mogis2013.org/
 - MidAmerica GIS Consortium (MAGIC), April 27- May 1, 2014, Kansas City, www.magicgis.org/
- Urban and Regional Information Systems Association (URISA), www.urisa.org

User Groups

- Regional GIS users groups
- Software specific: ArcGIS user groups
- Good site to learn about conferences and user groups -Missouri Spatial Data Information Service: http://www.msdis.missouri.edu/



More to Know Than Just GIS – Geospatial Technologies

- Geographic Information Systems (GIS)
- Global Positioning Systems (GPS)
- Remote sensing (satellite imagery)
- Geodatabase design
- Programming with a scripting language, like Python
- Web GIS applications



Questions?

Patricia L. Drews
Northwest Missouri State University
drews@nwmissouri.edu

